
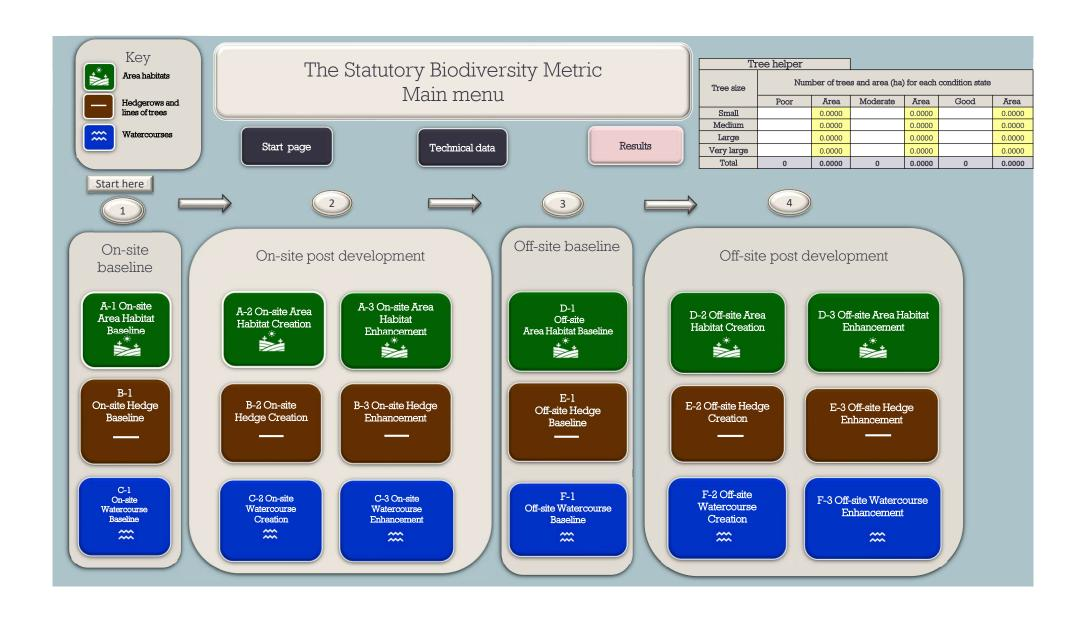
APPENDIX ES6.2


COMPLETED STATUTORY METRIC FOR THE CONSENTED RESTORATION SCHEME



The Statutory Biodiversity Metric Start page









Area habitat summary									
Total Net Unit Change	242.07								
Total Net % Change	N/A								
Trading Rules Satisfied	Yes √								
Area Check	Ārea Ācceptable √								

		Post intervention habitate											
				Distinctiveness	Condition	Strategic significance	Temporal multiplier Difficulty				Comments		
Ref	Broad Habitat	Proposed habitat	Area (hectares)	Distinctiveness	Condition	Strategic significance	Standard or adjusted time to target condition	Final time to target condition (years)		Habitat units delivered	User comments	Planning authority comments	Habitat reference number
1	Woodland and forest	Other woodland; broadleaved	4.0714	Medium	Moderate	Formally identified in local strategy	Standard time to target condition applied	15	Low	21.95	Cooks Hole Quarry		
2	Grassland	Modified grassland	47.0784	Low	Poor	Area/compensation not in local strategy/ no local strategy	Standard time to target condition applied	1	Low	90.86	Cooks Hole Quarry		
3	Grassland	Lowland calcareous grassland	12.0424	High	Moderate	Formally identified in local strategy	Standard time to target condition applied	10	High	38.40	Thomhaugh Landfill Site		
4	Heathland and shrub	Mixed scrub	4.3427	Medium	Moderate	Formally identified in local strategy	Standard time to target condition applied	5	Low	33.43	Thomhaugh Landfill Site		
5	Woodland and forest	Other woodland; broadleaved	10.3516	Medium	Moderate	Formally identified in local strategy	Standard time to target condition applied	15	Low	55.81	Thomhaugh Landfill Site		
6	Lakes	Ponds (priority habitat)	0.1385	High	Good	Formally identified in local strategy	Standard time to target condition applied	5	Medium	1.61	Thomhaugh Landfill Site		
7													
8													
9													
10													
	Total habitat area 78.03									242.07			

Site Area (Excluding area of individual trees, green walls, intertidal hard structures)
78.03

Mº to hectares conversion tool:

| Select a unit | Hectares | Mº |

Quarry and Thormnhaugh Landfill Site, Peterborough (Consented Restoration

B-2 On-Site Hedge Creation

Condense / Show Columns

Condense / Show Rows

Hedgerow summary										
Total Net Unit Change	13.60									
Total Net % Change	N/A									
Trading Rules Satisfied	Yes √									

Main Menu

		Proposed habitats		Distinctiveness	Condition	Strategic significance Temporal multiplier		er	Difficulty risk multipliers	Hedge units	Comments		
Ref	New hedge numbe	Habitat type	Length (km)	Distinctiveness	Condition	Strategic significance	Standard or adjusted time to target condition	Final time to target condition (years)	Final difficulty	delivered	User comments	Planning authority comments	Habitat reference number
1		Species-rich native hedgerow	1.5107	Medium	Good	Formally identified in local strategy	Standard time to target condition applied	12	Low	13.60			
2													
3													
4													
- 5													
6													
			1.51							13.60			